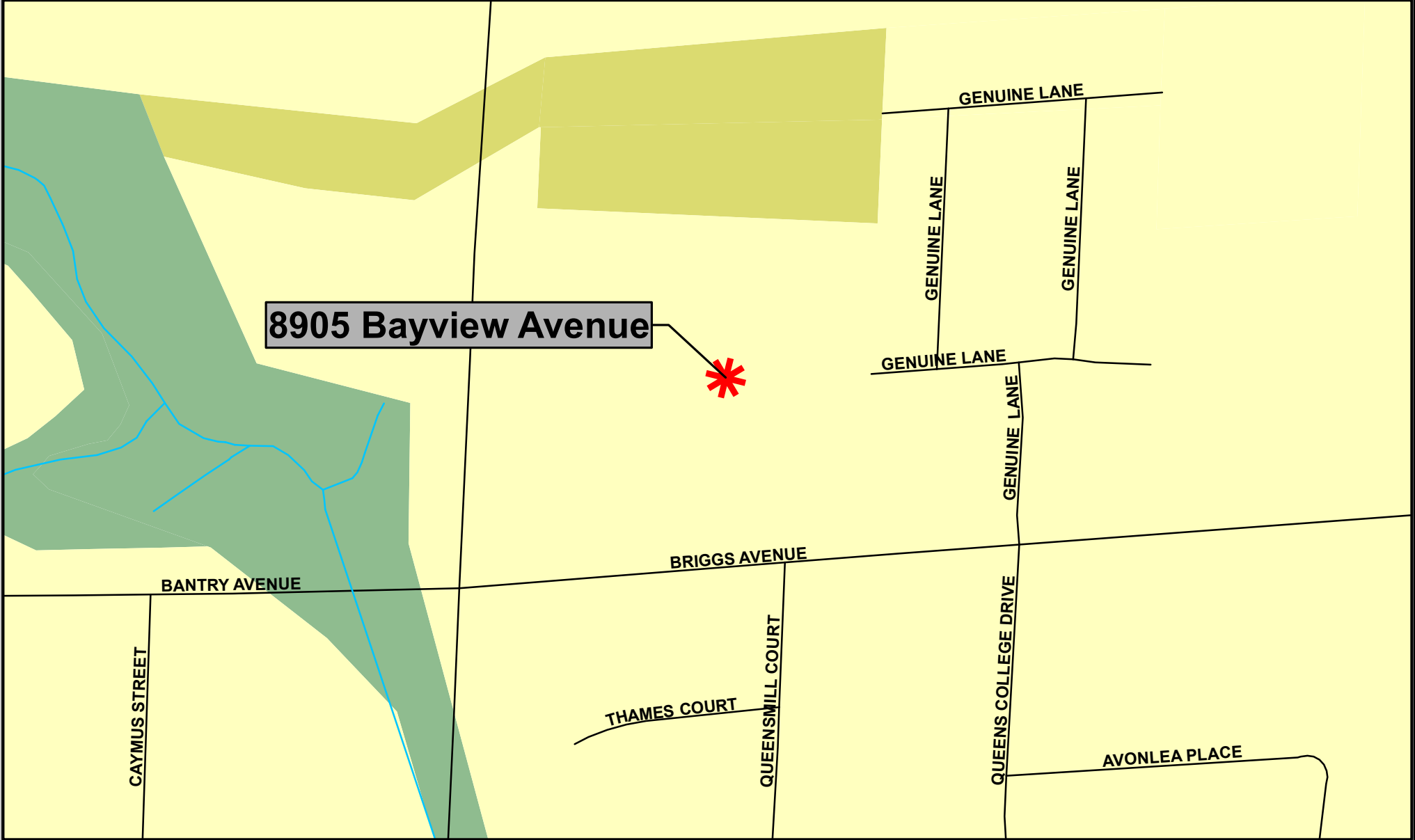







# MAP 2 - OFFICIAL PLAN DESIGNATION



## Legend

-  Subject Lands
-  SUBJECT AREAS
-  Natural Core
-  Natural Linkage
-  Neighbourhood

NOTE: The information provide in this map is a depiction of a portion of the Richmond Hill Official Plan. For accurate reference, the schedules and policies of the Richmond Hill Official Plan must be consulted. In the case of a discrepancy between the schedules and the policies of the Richmond Hill Official Plan, the policies shall take precedence.

BLOCK 27  
FILE No.D03-18015  
D02-14037



CITY OF RICHMOND HILL  
PLANNING AND REGULATORY  
SERVICES DEPARTMENT