Proposed Amendment 1 to

A PLACE TO GROW

Growth Plan for the Greater Golden Horseshoe

Approved by the Lieutenant Governor in Council, Order in Council No [placeholder]. This amendment to the Growth Plan for the Greater Golden Horseshoe 2019 was prepared and approved under the Places to Grow Act, 2005 to take effect on [placeholder].

What is in this document?

Preface

 This section explains why the Minister of Municipal Affairs and Housing is proposing an amendment to A Place to Grow: Growth Plan for the Greater Golden Horseshoe and describes what this document contains.

Proposed Amendment

- This section includes the text and the schedule of Proposed Amendment 1.
- It is recommended that this section be read in conjunction with A Place to Grow: Growth Plan for the Greater Golden Horseshoe, as it sets out proposed modifications and makes reference to definitions and policies included in A Place to Grow. Visit www.ontario.ca/growthplanning to view a copy of A Place to Grow.

Implementation

This section explains what actions will be required to implement Proposed Amendment 1. These
actions include a proposed approach regarding how the amendment would affect planning
matters already in process and a proposed timeline for municipalities to bring official plans into
conformity with A Place to Grow, as amended.

Seeking Feedback

• This section provides contact information for submitting feedback to the Ministry of Municipal Affairs and Housing on Proposed Amendment 1.

TABLE OF CONTENTS

Preface

Proposed Amendment 1 to A Place to Grow: Growth Plan for the Greater Golden Horseshoe

Schedule

Schedule 3 Distribution of Population and Employment for the Greater Golden Horseshoe to 2051

Implementation

Effective Date and Transition

Official Plan Conformity

Seeking Feedback

PREFACE

The Greater Golden Horseshoe (GGH) is one of the fastest growing regions in North America. It is anticipated to continue experiencing strong population and employment growth in the coming decades. It is the destination of choice for many people and businesses relocating from other parts of Canada and around the world.

The Province's *A Place to Grow: Growth Plan for The Greater Golden Horseshoe* (APTG) sets out a vision and policies to better manage this rapid growth, to plan for complete communities, and to protect the natural environment. It establishes policies and targets to ensure that municipalities have the land base and the infrastructure to accommodate growth now and into the future.

The APTG horizon currently extends to 2041, but it is clear that the region's population and economy will continue to expand beyond that timeframe. Under the Provincial Policy Statement, 2020, municipalities may make available land for urban development to accommodate the needs of the growth forecast for a time horizon of up to 25 years.

As part of the **More Homes More Choice: Ontario's Housing Supply Action Plan**, APTG was issued in May 2019, and the policies are starting to take shape in the GGH. The policies support the achievement of complete communities with access to transit networks, protected employment zones and an increase in the amount and variety of housing available. In fact, APTG supports the building of affordable housing options near transit.

Municipalities have the tools to plan to accommodate market demand and their forecasted growth in accordance with the policies of APTG. Through intensification, redevelopment of brownfield sites, more mixed-use development, and the efficient use of greenfield land, municipalities can plan to create more complete communities. APTG's policies ensure that infrastructure is optimized, and the natural environment is protected.

APTG reflects the importance of effective growth management in protecting the natural environment in long-term planning. Minimizing the negative impacts of unmanaged growth is a cornerstone of APTG. APTG works with provincial policies, such as but not limited to the *Provincial Policy Statement*, the *Lake Simcoe Protection Plan*, source protection plans under the *Clean Water Act*, and the *Greenbelt Plan* to manage and minimize impacts of unmanaged growth. It also supports efforts to protect the Great Lakes.

Growth Forecasts for the Greater Golden Horseshoe

The population and employment forecasts in Schedule 3 and Schedule 7 are key elements of APTG. Schedule 3 provides population and employment forecasts for each of the twenty-one upper- and single-tier municipalities in the GGH to 2041. Schedule 7 establishes population and employment forecasts for the lower-tier municipalities in the Simcoe Sub-area for 2031. The proposed Schedule 3 provides revised population and employment forecasts for upper- and single-tier municipalities in the Greater Golden Horseshoe.

Recognizing that growth will continue, the Minister is proposing an amendment to APTG to update the growth forecasts and extend the horizon of the forecasts and policies to 2051. If approved, the growth forecasts for the extended horizon, in combination with APTG policies, would ensure that a strong policy framework is in place as municipalities, partner ministries and other stakeholders look further into the future to plan for long-term growth. APTG includes a policy (5.2.4.7) that states that the Minister of Municipal Affairs and Housing will review the forecasts contained in Schedule 3 at least every five years in consultation with municipalities, and may revise the forecasts, where appropriate.

The Minister of Municipal Affairs and Housing has undertaken this review of the growth forecasts contained in Schedules 3 and 7 and is proposing a revised Schedule 3 and the removal of Schedule 7. The Minister is considering amending Schedule 3 in A Place to Grow with one of the following growth outlooks: The Reference Growth Forecasts, High Growth Scenario, or Low Growth Scenario. The Reference Forecast represents the most likely future growth outlook and is the result of extensive modelling and analysis. The High and Low Scenarios are variations based on different assumptions for comparative purposes.

The proposed forecasts in Schedule 3 would be applied at a minimum by upper- and single-tier municipalities through a municipal comprehensive review. The forecast review provided an opportunity to incorporate current information on a variety of matters into the development and allocation of the growth forecasts. These matters include APTG policies, demographic and economic trends, land availability, infrastructure investment, market trends, and water and wastewater servicing capacity.

The review of the forecasts has indicated that the GGH will continue to experience healthy growth overall. By 2051, under the Reference Forecast, the region is forecasted to grow to almost 15 million people and over 7 million jobs.

Immigration will continue to be the most significant driver of population growth in the GGH as a large proportion of all immigrants to Canada settle in the region.

Detailed information on the forecast method, assumptions, and household information which informs Proposed Amendment 1 is available in the report *Greater Golden Horseshoe: Growth Forecasts to 2051: Technical Report April 2020.* This report also includes revised forecast

information in five-year intervals up to and including 2051. It is available on Hemson Consulting Limited's website at www.hemson.com.

Aggregate Mineral Resource Extraction

Mineral aggregate resources play an important role in the development of housing and municipal infrastructure. Ensuring adequate aggregate resources are available is critical to achieving the success of APTG. The proposed changes will make it easier to establish mineral aggregate operations closer to market and the product's end users throughout the GGH.

The proposed change to the Plan's aggregates policies would be more permissive of new aggregate operations, wayside pits, and quarries within the Natural Heritage System for the Growth Plan. This change will not impact the Greenbelt.

Provincially Significant Employment Zones

The government is consulting on a proposed change to an employment policy within APTG. The policy amendment would allow conversions of employment areas identified as provincially significant employment zones and located within a major transit station area, as delineated in an official plan, to occur before the next municipal comprehensive review. This does not change municipal zoning by-laws or other conversion policies within A Place to Grow.

Alignment with Provincial Policy Statement, 2020

The Provincial Policy Statement (PPS) is a consolidated statement of the government's policies on land use planning and the most recent version came into effect on May 1, 2020. The proposed changes in this regard, which are mostly technical in nature, would ensure that A Place to Grow reflects up to date references to the new PPS and maintains consistency across the planning system. The changes include changing references from the PPS, 2014 to PPS, 2020, updating the PPS planning horizon, aligning or updating definitions and terms and including a reference to the housing policy statement and aligning Indigenous engagement to the PPS.

Proposed Amendment 1

Proposed Amendment 1 has been prepared under the *Places to Grow Act, 2005*. It provides population and employment forecasts to be used for planning and managing growth in the Greater Golden Horseshoe. Key elements of Proposed Amendment 1 include:

- Changes to the text of APTG to extend the Plan's horizon to 2051 and to provide clarity regarding the application of Schedule 3 to 2051;
- Changes to the text of APTG to remove the prohibition on new mineral aggregate operations, wayside pits and quarries from habitats of endangered species and threatened species within the Natural Heritage System for the Growth Plan;

- Changes to the text of APTG to permit municipalities to undertake employment area conversions outside the municipal comprehensive review for lands that are identified as provincially significant employment zones and within major transit station areas;
- Changes to align the text of APTG with the PPS 2020, including specification that planning authorities shall engage with Indigenous communities; and
- A new Schedule 3 to replace the existing Schedule 3 and Schedule 7 in APTG. The new Schedule 3 includes population and employment forecasts for upper- and single- tier municipalities to 2051. Schedule 7 will be removed.

The forecasts for 2041 in the proposed Schedule 3 are the same as the forecasts for 2041 in the existing Schedule 3. The Minister is proposing to maintain the forecasts for 2041 to ensure continuity of the work that municipalities have undertaken to bring their official plans into conformity with these forecasts.

While Proposed Amendment 1, if approved, would result in changes to APTG including extended forecasts, it is important to note that until any amendment is approved, the forecasts currently in APTG continue to have force and effect under the *Places to Grow Act*, 2005. The *Places to Grow Act*, 2005 requires that any decision under the *Planning Act* or the *Condominium Act*, 1998, conform with APTG, subject to any transition rules set out in *Ontario Regulation* 311/06.

The Minister of Municipal Affairs and Housing is issuing Proposed Amendment 1 pursuant to the *Places to Grow Act*, 2005, for consultation. After considering all submissions and comments received, the Minister may modify Proposed Amendment 1 and will submit an Amendment with recommendations to the Lieutenant Governor in Council for a decision. If approved, the Amendment would come into effect on the date set out in the decision.

Also included in this document are a number of proposed actions that may be taken to implement the Amendment, if approved. These include:

- Possible approach to transition, to clarify how planning matters that are currently in process will be affected by the Amendment, if approved; and
- A possible timeframe, to be set by the Minister, for municipalities to bring official plans into conformity with APTG as revised by the Amendment, if approved.

These actions are outlined in the section following Proposed Amendment 1, and the Ministry is seeking your feedback on these proposed actions as well.

Your feedback on this document is greatly appreciated. Information about how to provide your comments can be found in the Seeking Feedback section at the end of this document.

Proposed Amendment 1 to A Place to Grow: Growth Plan for The **Greater Golden** This page is the start of the Proposed Horseshoe

Amendment. Text boxes in this section are for explanatory purposes and will not form part of the Amendment, if approved.

1. Introduction

1.2.2 is amended by adding a new sentence after the second sentence of the first paragraph that states "It was most recently amended through an Order in Council under that Act that came into effect on [placeholder for effective date]".

The third sentence in the first paragraph would read, "It was most recently amended through an Order in Council under that Act that came into effect on [placeholder for effective date]."

1.2.2 is amended by deleting "made on or after May 16, 2019" in the second sentence in the second paragraph.

The second sentence in the second paragraph would read, "All decisions in respect of the exercise of any authority that affects a planning matter will conform with this Plan, subject to any legislative or regulatory provisions providing otherwise."

1.2.3 is amended by replacing "up to 20 years" with "up to 25 years" in the first sentence of the eighth paragraph and replacing "2041" with "2051" in the second sentence of the eighth paragraph.

The first two sentences of the eighth paragraph would read, "While the PPS, 2020 provides for a time horizon of up to 25 years for making sufficient land available to meet projected needs, policy 1.1.2 of the PPS, 2020 provides that a provincial plan may provide an alternative time horizon for specific areas of the province. Within the GGH, this Plan provides that the applicable time horizon for land use planning is 2051."

1.2.3 is amended by adding "For example, "will" and "shall" are used interchangeably for policies that indicate positive directives in the same way that just "shall" is generally used in other provincial plans. Similarly, expressions like "is not" and "will not be" are used for policies that set out limitations and prohibitions in the same way as "shall not" is generally used in other plans." at the end of the twelfth paragraph.

The twelfth paragraph would read, "Each policy provides direction on how it is to be implemented, how it is situated within this Plan, and how it relates to other policies. The choice of language in the policies is intended to distinguish between the types of policies and the nature of implementation. For example, "will" and "shall" are used interchangeably for policies that indicate positive directives in the same way that just "shall" is generally used in other provincial plans. Similarly, expressions like "is not" and "will not be" are used for policies that set out limitations and prohibitions in the same way as "shall not" is generally used in other plans."

2. Where and How to Grow

2.1 is amended by replacing "2041" with "2051", "13.5 million" with ", at a minimum, 14.9" million, and "6.3 million" with "7.0 million" in the second sentence of the first paragraph.

The second sentence in the second paragraph of section 2.1 would read, "By 2051, this area is forecast to grow to, at a minimum, 14.9 million people and 7.0 million jobs."

2.2.1 is amended by adding "or such higher forecasts as established by the applicable upper- or single-tier municipality through its *municipal comprehensive review*" after "Schedule 3" in policy 2.2.1.1.

Policy 2.2.1.1 would read, "Population and employment forecasts contained in Schedule 3 or such higher forecasts as established by the applicable upper- or single-tier municipality through *its municipal comprehensive review* will be used for planning and managing growth in the *GGH* to the horizon of this Plan in accordance with the policies in subsection 5.2.4."

2.2.5 is amended by adding "unless the part of the *employment area* is located within a *major transit station area* as delineated in accordance with the policies in subsection 2.2.4." at the end of policy 2.2.5.10 c).

Policy 2.2.5.10 c) would read, "not include any part of an *employment area* identified as a *provincially significant employment* zone unless the part of the employment area is located within a major transit station area as delineated in accordance with the policies in subsection 2.2.4."

- 2.2.6 is amended by deleting "and" at the end of policy 2.2.6.1 c), adding new sub-policy d) to policy 2.2.6.1 that states "address housing needs in accordance with provincial policy statements such as the Policy Statement: "Service Manager Housing and Homelessness Plans; and", and renumbering existing sub-policy d) as sub policy e).
- 2.2.6 is amended by deleting "b) and c)" and replacing it with "b), c) and d)" in policy 2.2.6.1 e)

Policy 2.2.6.1 d) would read "address housing needs in accordance with provincial policy statements such as the Policy Statement: Service Manager Housing and Homelessness Plans; and"

Policy 2.2.6.1 e) would read "implement policy 2.2.6.1 a), b), c) and d) through official plan policies and designations and zoning by-laws."

4. Protecting What is Valuable

4.2.8 is amended by adding "and" at the end of policy 4.2.8.2 a) i., deleting policy 4.2.8.2 a) ii. "habitat of endangered species and threatened species" and renumbering the policy accordingly.

Policy 4.2.8.2 a) ii would read, "ii) significant woodlands unless the woodland is occupied by young plantation or early successional habitat, as defined by the Province, in which case, the application must demonstrate that policies 4.2.8.4 b) and c) and 4.2.8.5 c) have been addressed and that they will be met by the operation;"

5. Implementation and Interpretation

5.2.3 is amended by deleting ", First Nations and Métis communities," from policy 5.2.3.3.

Policy 5.2.3.3 would read, "Municipalities are encouraged to engage the public and stakeholders in local efforts to implement this Plan, and to provide the necessary information to ensure the informed involvement of local citizens."

5.2.3 is amended by adding a new policy 5.2.3.4 reading, "Municipalities shall engage Indigenous communities in local efforts to implement this Plan, and to provide the necessary information to ensure the informed involvement of these communities." and by renumbering current policies 5.2.3.4 to 5.2.3.6 accordingly.

Policy 5.2.3.4 would read, "Municipalities shall engage Indigenous communities in local efforts to implement this Plan, and to provide the necessary information to ensure the informed involvement of these communities."

5.2.3 is amended by replacing "are encouraged to" with "shall", replacing "First Nations and Métis" with "Indigenous" and deleting "Municipalities are encouraged to build constructive, cooperative relationships with First Nations and Métis communities and to facilitate knowledge sharing in growth management and land use planning processes" in policy 5.2.3.7.

Policy 5.2.3.7 would read, "Planning authorities shall co-ordinate planning matters with Indigenous communities throughout the planning process to ensure that appropriate engagement is undertaken."

5.2.4 is amended by adding "or such higher forecasts as are established by the applicable upper- or single-tier municipality through its *municipal comprehensive review*" at the end of policy 5.2.4.1.

Policy 5.2.4.1 would read, "All references to forecasted growth to the horizon of this Plan are references to the population and employment forecasts in Schedule 3 or such higher forecasts as established by the applicable upper- or single-tier municipality through its *municipal comprehensive review*."

5.2.4 is amended by adding "or such higher forecasts as are established through the *municipal comprehensive review*" after "forecasts in Schedule 3" in policy 5.2.4.2.

Policy 5.2.4.2 would read, "All upper- and single-tier municipalities will, through a *municipal comprehensive* review, apply the forecasts in Schedule 3 or such higher forecasts as are established through the *municipal* comprehensive review for planning and managing growth to the horizon of the Plan."

5.2.4 is amended by deleting "July 1, 2017" and replacing it with "[placeholder for effective date]" in policy 5.2.4.3.

Policy 5.2.4.3 would read, "The population and employment forecasts and plan horizon contained in the applicable upper- or single-tier official plan that is approved and in effect as of [placeholder for effective date] will apply to all planning matters in that municipality, including lower-tier planning matters where applicable, until the upper- and single-tier municipality has applied the forecasts in Schedule 3 in accordance with policy 5.2.4.2 and those forecasts are approved and in effect in the upper- or single-tier official plan."

5.2.4 is amended by deleting "and Schedule 7" in policy 5.2.4.6.

Policy in 5.2.4.6 would read, "Outside of a *municipal comprehensive review*, the forecasts in Schedule 3 cannot be applied on a site-specific scale as the basis for approving or refusing proposals for development that would otherwise conform with all the policies of this Plan".

6. Simcoe Sub-area

- 6.1 is amended by deleting "The intent is that by 2031 development for all the municipalities within Simcoe County will not exceed the overall population and employment forecasts for Simcoe County contained in Schedule 7" in the second paragraph.
- 6.1 is amended by deleting "to 2031" in the third sentence of the third paragraph.

The third sentence of the third paragraph would read, "By providing further direction on where growth is to occur in the *Simcoe sub-area*, it also establishes a foundation for municipalities to align *infrastructure* investments with growth management, optimize the use of existing and planned *infrastructure*, co-ordinate water and wastewater services, and promote *green infrastructure* and innovative technologies."

- 6.2 is amended by deleting policy 6.2.1.
- 6.2 is amended by deleting "Beyond 2031," at the beginning of policy 6.2.2 and renumbering this policy to 6.2.1. Policy 6.2.3 is renumbered to policy 6.2.2.

Policy 6.2.1 would read, "Through the next *municipal comprehensive review*, Simcoe County will allocate the growth forecasts in Schedule 3 to lower-tier municipalities in accordance with policy 5.2.3.2 e) in a manner that implements the policies of this Plan, such that a significant portion of population and employment growth is directed to lower-tier municipalities that contain *primary settlement areas*."

6.5 is amended by replacing "Section 6, Schedule 7, and Schedule 8" with "Section 6 and Schedule 8" in policy 6.5.2.

Policy 6.5.2 would read, "For the *Simcoe Sub-area*, where there is conflict between policies in Section 6 and Schedule 8 and the rest of this Plan, the policies in Section 6 and Schedule 8 prevail."

7. Definitions

The definition of "Cultural Heritage Landscape" is deleted and replaced with "A defined geographical area that may have been modified by human activity and is identified as having cultural heritage value or interest by a community, including an Indigenous community. The area may include features such as buildings, structures, spaces, views, archaeological sites or natural elements that are valued together for their interrelationship, meaning or association. *Cultural heritage landscapes* may be properties that have been determined to have cultural heritage value or interest under the Ontario Heritage Act or have been included on federal and/or international registers, and/or protected through official plan, zoning by-law, or other land use planning mechanisms."

The definition of Cultural Heritage Landscape would read, "A defined geographical area that may have been modified by human activity and is identified as having cultural heritage value or interest by a community, including an Indigenous community. The area may include features such as buildings, structures, spaces, views, archaeological sites or natural elements that are valued together for their interrelationship, meaning or association. *Cultural heritage landscapes* may be properties that have been determined to have cultural heritage value or interest under the Ontario Heritage Act or have been included on federal and/or international registers, and/or protected through official plan, zoning by-law, or other land use planning mechanisms. (PPS, 2020)"

The definition of "Ecological Function" is amended by deleting ", including *hydrologic functions* and biological, physical, chemical and socio-economic interactions" and adding a new sentence at the end, stating "These may include biological, physical and socio-economic interactions."

The definition of Ecological Function would read, "The natural processes, products or services that living and non-living environments provide or perform within or between species, ecosystems and landscapes. These may include biological, physical and socio-economic interactions. (PPS, 2020)"

The definition of "Habitat of Endangered Species and Threatened Species" is deleted and replaced with "Habitat within the meaning of section 2 of the Endangered Species Act, 2007."

The definition for Habitat of Endangered Species and Threatened Species would read, "Habitat within the meaning of section 2 of the Endangered Species Act, 2007 (PPS, 2020)."

The list of definitions is amended by adding "Impacts of a Changing Climate" and defining it as "The present and future consequences from changes in weather patterns at

The definition of Impacts of a Changing Climate would read, "The present and future consequences from changes in weather patterns at local and regional levels including extreme weather events and increased climate variability. (PPS, 2020)"

local and regional levels including extreme weather events and increased climate variability."

The definition of "Municipal Water and Wastewater Systems" is amended by adding, "including centralized and decentralized systems" at the end of clause d).

Clause d) of the definition of Municipal Water and Wastewater Systems would read, "d) that is in a prescribed class of municipal drinking-water systems as defined in regulation under the Safe Drinking Water Act, 2002, including centralized and decentralized systems."

The definition of "On-farm Diversified Uses" is amended by adding a new sentence at the end, stating "Ground-mounted solar facilities are permitted in *prime agricultural areas* and *specialty crop areas* only as *on-farm diversified uses*."

The definition of On-farm Diversified Uses would read, "Uses that are secondary to the principal agricultural use of the property and are limited in area. *On-farm diversified uses* include, but are not limited to, home occupations, home industries, agri-tourism uses, and uses that produce value-added agricultural products. Ground-mounted solar facilities are permitted in *prime agricultural areas* and *specialty crop areas* only as *on-farm diversified uses*. (PPS, 2020)"

The definition of "Public Service Facilities" is amended by replacing "health and educational programs" with "health and educational programs, long-term care services".

The definition of Public Service Facilities would read, "Land, buildings and structures for the provision of programs and services provided or subsidized by a government or other body, such as social assistance, recreation, police and fire protection, health and educational programs, long-term care services, and cultural services. *Public service facilities* do not include *infrastructure*."

8. Housekeeping Changes

All references to "PPS, 2014" are replaced with references to "PPS, 2020"

References to "PPS, 2014" throughout A Place to Grow would be replaced with "PPS, 2020".

1.1, 2.1, 2.2.1.4, and 4.2.10.2 are amended by replacing "climate change impacts" with "impacts of a changing climate".

References to "climate change impacts" throughout A Place to Grow would be replaced with "impacts of changing climate".

1.2.1, 2.1, 2.2.1.4, 2.2.4.9 and 2.2.6.1 are amended by replacing "second units" with "additional residential units".

References to "second units" throughout A Place to Grow would be replaced with "additional residential units".

Schedule

Below are the population and employment forecasts for all GGH upper- and single-tier municipalities in 10-year increments to 2051 under three growth outlooks: Reference Forecast, and High and Low Scenarios. The **three tables appear here for consultation purposes only** as the final Schedule 3 will only include one table, based on feedback received. The Reference Forecast represents the most probable future growth outlook and the High and Low Scenarios are presented to illustrate possible growth prospects under a set of different assumptions about the future economic and migration outlook.

All numbers presented are for consultation purposes only and are subject to change.

Schedule 7 is deleted, and Schedule 3 is replaced by one of the following proposed Schedule 3 tables:


Reference Forecast - Mock A

Reference Forecast

Distribution of Population and Employment for the Greater Golden Horseshoe to 2051						
	POPULATION			EMPLOYMENT		
	2031	2041	2051	2031	2041	2051
Region of Durham	970,000	1,190,000	1,300,000	360,000	430,000	460,000
Region of York	1,590,000	1,790,000	2,020,000	790,000	900,000	990,000
City of Toronto	3,190,000	3,400,000	3,650,000	1,660,000	1,720,000	1,980,000
Region of Peel	1,770,000	1,970,000	2,280,000	880,000	970,000	1,070,000
Region of Halton	820,000	1,000,000	1,100,000	390,000	470,000	500,000
City of Hamilton	680,000	780,000	820,000	310,000	350,000	360,0000
GTHA TOTAL*	9,010,000	10,130,000	11,170,000	4,380,000	4,820,000	5,360,000
County of Northumberland	100,000	110,000	122,000	36,000	39,000	44,000
County of Peterborough	70,000	76,000	82,000	20,000	24,000	26,000
City of Peterborough	103,000	115,000	125,000	52,000	58,000	63,000
City of Kawartha Lakes	100,000	107,000	117,000	29,000	32,000	39,000
County of Simcoe	416,000	497,000	555,000	132,000	152,000	198,000
City of Barrie	210,000	253,000	298,000	101,000	129,000	150,000
City of Orillia	41,000	46,000	49,000	21,000	23,000	26,000
County of Dufferin	80,000	85,000	95,000	29,000	32,000	39,000
County of Wellington	122,000	140,000	160,000	54,000	61,000	70,000
City of Guelph	177,000	191,000	203,000	94,000	101,000	116,000
Region of Waterloo	742,000	835,000	923,000	366,000	404,000	470,000
County of Brant	49,000	57,000	59,000	22,000	26,000	26,000
City of Brantford	139,000	163,000	165,000	67,000	79,000	80,000
County of Haldimand	57,000	64,000	75,000	22,000	25,000	29,000
Region of Niagara	543,000	610,000	674,000	253,000	265,000	272,000
OUTER RING TOTAL*	2,940,000	3,350,000	3,700,000	1,280,000	1,450,000	1,650,000
TOTAL GGH*	11,950,000	13,480,000	14,870,000	5,650,000	6,270,000	7,010,000

Note: Numbers rounded off to rearest 10,000 for GTAH municipalities, GTAH Total and Outer Ring Total, and to nearest 1,000 for outer ring municipalities.

*Total may not add up due to rounding.



SCHEDULE 3

Reference Forecast - Mock B

Reference Forecast

Distribution of Population and Employment for the Greater Golden Horseshoe to 2051				
	POPULATION	EMPLOYMENT		
	2051	2051		
Region of Durham	1,300,000	460,000		
Region of York	2,020,000	990,000		
City of Toronto	3,650,000	1,980,000		
Region of Peel	2,280,000	1,070,000		
Region of Halton	1,100,000	500,000		
City of Hamilton	820,000	360,0000		
GTHA TOTAL*	11,170,000	5,360,000		
County of Northumberland	122,000	44,000		
County of Peterborough	82,000	26,000		
City of Peterborough	125,000	63,000		
City of Kawartha Lakes	117,000	39,000		
County of Simcoe	555,000	198,000		
City of Barrie	298,000	150,000		
City of Orillia	49,000	26,000		
County of Dufferin	95,000	39,000		
County of Wellington	160,000	70,000		
City of Guelph	203,000	116,000		
Region of Waterloo	923,000	470,000		
County of Brant	59,000	26,000		
City of Brantford	165,000	80,000		
County of Haldimand	75,000	29,000		
Region of Niagara	674,000	272,000		
OUTER RING TOTAL*	3,700,000	1,650,000		
TOTAL GGH*	14,870,000	7,010,000		

Note: Numbers rounded off to nearest 10,000 for GTAH municipalities, GTAH Total and Outer Ring Total, and to nearest 1,000 for outer ring municipalities.

"Total may not add up due to rounding."






SCHEDULE 3

Low Scenario - Mock A

Low Scenario

Distribution of Population and Employment for the Greater Golden Horseshoe to 2051						
	POPULATION		EMPLOYMENT			
	2031	2041	2051	2031	2041	2051
Region of Durham	970,000	1,190,000	1,250,000	360,000	430,000	450,000
Region of York	1,590,000	1,790,000	1,930,000	790,000	900,000	950,000
City of Toronto	3,190,000	3,400,000	3,440,000	1,660,000	1,720,000	1,860,000
Region of Peel	1,770,000	1,970,000	2,140,000	880,000	970,000	1,000,000
Region of Halton	820,000	1,000,000	1,060,000	390,000	470,000	480,000
City of Hamilton	680,000	780,000	790,000	310,000	350,000	340,000
GTHA TOTAL*	9,010,000	10,130,000	10,610,000	4,380,000	4,820,000	5,070,000
County of Northumberland	100,000	110,000	119,000	36,000	39,000	42,000
County of Peterborough	70,000	76,000	80,000	20,000	24,000	24,000
City of Peterborough	103,000	115,000	122,000	52,000	58,000	62,000
City of Kawartha Lakes	100,000	107,000	114,000	29,000	32,000	38,000
County of Simcoe	416,000	497,000	540,000	132,000	152,000	188,000
City of Barrie	210,000	253,000	290,000	101,000	129,000	150,000
City of Orillia	41,000	46,000	48,000	21,000	23,000	26,000
County of Dufferin	80,000	85,000	93,000	29,000	32,000	38,000
County of Wellington	122,000	140,000	156,000	54,000	61,000	67,000
City of Guelph	177,000	191,000	198,000	94,000	101,000	115,000
Region of Waterloo	742,000	835,000	892,000	366,000	404,000	453,000
County of Brant	49,000	57,000	58,000	22,000	26,000	23,000
City of Brantford	139,000	163,000	161,000	67,000	79,000	79,000
County of Haldimand	57,000	64,000	73,000	22,000	25,000	28,000
Region of Niagara	543,000	610,000	658,000	253,000	265,000	264,000
OUTER RING TOTAL*	2,940,000	3,350,000	3,600,000	1,280,000	1,450,000	1,600,000
TOTAL GGH*	11,950,000	13,480,000	14,210,000	5,650,000	6,270,000	6,670,000

Note: Numbers rounded off to nearest 10,000 for GTAH municipalities, GTAH Total and Outer Ring Total, and to nearest 1,000 for outer ring municipalities
*Total may not add up due to rounding



SCHEDULE 3

Low Scenario - Mock B

Low Scenario

Distribution of Population and Employment for the Greater Golden Horseshoe to 2051				
	POPULATION	EMPLOYMENT		
	2051	2051		
Region of Durham	1,250,000	450,000		
Region of York	1,930,000	950,000		
City of Toronto	3,440,000	1,860,000		
Region of Peel	2,140,000	1,000,000		
Region of Halton	1,060,000	480,000		
City of Hamilton	790,000	340,000		
GTHA TOTAL*	10,610,000	5,070,000		
County of Northumberland	119,000	42,000		
County of Peterborough	80,000	24,000		
City of Peterborough	122,000	62,000		
City of Kawartha Lakes	114,000	38,000		
County of Simcoe	540,000	188,000		
City of Barrie	290,000	150,000		
City of Orillia	48,000	26,000		
County of Dufferin	93,000	38,000		
County of Wellington	156,000	67,000		
City of Guelph	198,000	115,000		
Region of Waterloo	892,000	453,000		
County of Brant	58,000	23,000		
City of Brantford	161,000	79,000		
County of Haldimand	73,000	28,000		
Region of Niagara	658,000	264,000		
OUTER RING TOTAL*	3,600,000	1,600,000		
TOTAL GGH*	14,210,000	6,670,000		

*Note: Numbers rounded off to nearest 10,000 for GTAH municipalities, GTAH Total and Outer Ring Total, and to nearest 1,000 for outer ring municipalities.

Total may not add up due to rounding



SCHEDULE 3

High Scenario - Mock A

High Scenario

Distribution of Population and Employment for the Greater Golden Horseshoe to 2051						
	POPULATION		EMPLOYMENT			
	2031	2041	2051	2031	2041	2051
Region of Durham	970,000	1,190,000	1,340,000	360,000	430,000	480,000
Region of York	1,590,000	1,790,000	2,110,000	790,000	900,000	1,040,000
City of Toronto	3,190,000	3,400,000	3,770,000	1,660,000	1,720,000	2,060,000
Region of Peel	1,770,000	1,970,000	2,430,000	880,000	970,000	1,140,000
Region of Halton	820,000	1,000,000	1,160,000	390,000	470,000	520,000
City of Hamilton	680,000	780,000	850,000	310,000	350,000	370,000
GTHA TOTAL*	9,010,000	10,130,000	11,650,000	4,380,000	4,820,000	5,610,000
County of Northumberland	100,000	110,000	125,000	36,000	39,000	45,000
County of Peterborough	70,000	76,000	84,000	20,000	24,000	28,000
City of Peterborough	103,000	115,000	128,000	52,000	58,000	64,000
City of Kawartha Lakes	100,000	107,000	119,000	29,000	32,000	40,000
County of Simcoe	416,000	497,000	571,000	132,000	152,000	210,000
City of Barrie	210,000	253,000	307,000	101,000	129,000	150,000
City of Orillia	41,000	46,000	51,000	21,000	23,000	26,000
County of Dufferin	80,000	85,000	98,000	29,000	32,000	40,000
County of Wellington	122,000	140,000	168,000	54,000	61,000	79,000
City of Guelph	177,000	191,000	214,000	94,000	101,000	118,000
Region of Waterloo	742,000	835,000	988,000	366,000	404,000	505,000
County of Brant	49,000	57,000	61,000	22,000	26,000	29,000
City of Brantford	139,000	163,000	170,000	67,000	79,000	80,000
County of Haldimand	57,000	64,000	77,000	22,000	25,000	29,000
Region of Niagara	543,000	610,000	700,000	253,000	265,000	284,000
OUTER RING TOTAL*	2,940,000	3,350,000	3,860,000	1,280,000	1,450,000	1,730,000
TOTAL GGH*	11,950,000	13,480,000	15,510,000	5,650,000	6,270,000	7,330,000

Note: Numbers rounded off to nearest 1,0000 for GTAH municipalities, GTAH Total and Outer Ring Total, and to nearest 1,0000 for outer ring municipalities.

*Total may notated up due to nounding




SCHEDULE 3

High Scenario - Mock B

High Scenario

Distribution of Population and Employment for the Greater Golden Horseshoe to 2051			
	POPULATION EMPLOYMEN		
	2051	2051	
Region of Durham	1,340,000	480,000	
Region of York	2,110,000	1,040,000	
City of Toronto	3,770,000	2,060,000	
Region of Peel	2,430,000	1,140,000	
Region of Halton	1,160,000	520,000	
City of Hamilton	850,000	370,000	
GTHA TOTAL*	11,650,000	5,610,000	
County of Northumberland	125,000	45,000	
County of Peterborough	84,000	28,000	
City of Peterborough	128,000	64,000	
City of Kawartha Lakes	119,000	40,000	
County of Simcoe	571,000	210,000	
City of Barrie	307,000	150,000	
City of Orillia	51,000	26,000	
County of Dufferin	98,000	40,000	
County of Wellington	168,000	79,000	
City of Guelph	214,000	118,000	
Region of Waterloo	988,000	505,000	
County of Brant	61,000	29,000	
City of Brantford	170,000	80,000	
County of Haldimand	77,000	29,000	
Region of Niagara	700,000	284,000	
OUTER RING TOTAL*	3,860,000	1,730,000	
TOTAL GGH*	15,510,000	7,330,000	

Note: Numbers rounded off to nearest 10,000 for GTAH municipalities, GTAH Total and Outer Ring Total, and to nearest 1,000 for outer ring municipalities.



SCHEDULE 3

municipalities. *Total may not add up due to rounding

IMPLEMENTATION

How to read this section

This implementation section would not form part of the text of the amendment to A Place to Grow: Growth Plan for the Greater Golden Horseshoe.

This section sets out the proposed actions to implement the Amendment, if approved.

This section includes proposed actions that are necessary to implement the Amendment, if approved. These include:

- Transition provisions that may be set out in a regulation made by the Minister to clarify how planning matters that are currently in process will be affected by the Amendment, if approved
- A proposed timeframe, to be set by the Minister, for municipalities to bring official plans into conformity with the Amendment, if approved.

The Ministry of Municipal Affairs and Housing welcomes your feedback on these actions.

Effective Date and Transition

This section contains a discussion of transitional matters related to implementation of the Amendment, if approved, and a proposal about how Proposed Amendment 1 would apply to specific matters. An amendment to O. Reg. 311/06, which was last amended in September 2019, by the Minister pursuant to section 19 of the *Places to Grow Act*, 2005 would need to be done to address transitional matters.

It is proposed that the Minister would make the following housekeeping modifications to O. Reg. 311/06 to facilitate implementation of Amendment 1 to A Place to Grow, if approved:

- Provide that rules that required conformity with the Growth Plan for the Greater Golden Horseshoe 2019 would now require conformity with the Plan as amended by Amendment 1; and
- Provide that where the Local Planning Appeal Tribunal has completed a hearing but not yet issued a decision in respect of a matter required to conform with the Growth Plan for the Greater Golden Horseshoe 2019, those decisions are required to conform with the Plan as it read before Amendment 1.

The effective date of any Amendment to APTG would be the date specified in any order of the Lieutenant Governor in Council pursuant to section 10 of the *Places to Grow Act*, 2005.

Any application commenced, but where no decision has been made prior to the effective date of any amendment, would be subject to the policies of APTG, as amended, unless a transition regulation exempts decisions on the matter from the requirement to conform with the amendment.

Subject to the limited transitional rules mentioned above, the Minister is not proposing any other new transitional rules. This would mean that the policies in Proposed Amendment 1, if approved would need to be used in most decisions immediately after they come into effect, including in the current municipal comprehensive review.

We are seeking your feedback on transitional issues associated with implementation of the Amendment, if approved.

Official Plan Conformity

Under section 12 of the *Places to Grow Act*, 2005, the official plan of a municipality must be brought into conformity with a growth plan within three years of the growth plan coming into effect. Subsection 12 (3) gives the Minister the ability to set an alternate date for a municipality to meet the conformity requirements.

The proposed approach is to retain the current date for conformity as July 1, 2022 for APTG as amended.

SEEKING FEEDBACK

Your feedback is greatly appreciated and will be taken into consideration. Please tell us what you think. For more information on A Place to Grow: Growth Plan for the Greater Golden Horseshoe, please visit ontario.ca/growthplanning.

Please send your comments and questions by *July 31, 2020* to:

e-mail: growthplanning@ontario.ca

For more information, including how to receive a printed copy, please call 1-866-479-9781 or TTY 1-800-239-4224. Toronto area residents can call 416-325-1210.

Notices Regarding Collection of Information

Notice to Organizations and Businesses:

Please note than any comments or submissions that are made on behalf of an organization or business may be shared or disclosed. By submitting comments, you are deemed to consent to the sharing of information contained in the comments and your business contact information. Business contact information is the name, title and contact information of anyone submitting comments in a business, professional or official capacity.

Notice to Individuals about the Collection of Personal Information:

Any collection of personal information is under the authority of the Places to Grow Act, 2005 for the purpose of obtaining input on Proposed Amendment 1 to A Place to Grow: Growth Plan for the Greater Golden Horseshoe. If you have questions about the collection, use and disclosure of this information please contact:

Senior Information and Privacy Advisor Ministry of Municipal Affairs 777 Bay Street Toronto ON M7A 2J3 416-585-7094

1-866-479-9781 GrowthPlanning@ontario.ca