The Corporation of the City of Richmond Hill By-law 108-20

A By-law to Remove Certain Lands from Part Lot Control

Whereas pursuant to Section 50(7) of the Planning Act, R.S.O. 1990, c. P. 13 (the "Planning Act"), the Council of a local municipality may by by-law provide that subsection 50(5) of the Planning Act does not apply to land that is within such Registered Plan or Plans of Subdivision or parts of them as are designated in the by-law;

And Whereas pursuant to Confirmatory By-law 90-20, the Council of the City of Richmond Hill delegated the legislative power to the City Manager to enact a by-law to remove lands from part lot control pursuant to Subsection 50(7) of the Planning Act;

Now Therefore The Corporation of the City of Richmond Hill enacts as follows:

- That subsection 50(5) of the Planning Act as amended, does not apply to the Registered Plan or parts thereof described as follows:
 - a) ALL and SINGULAR those certain parcels or tracts of land in premises situate, lying and being in the City of Richmond Hill, in The Regional Municipality of York, and being composed of Lots 1 and 2, Plan 65M-4571 and Blocks 259, 260 and 279, Plan 65M-4571, registered in the Land Registry Office for the Land Titles Division of York Region.
- 2. That this By-law shall expire two (2) years after the date of its enactment.

Passed this	day of August, 2020.	Approved for execution in accordance with By-law 90-20:
Dave Barrow Mayor		Mary-Anne Dempster City Manager
Stephen M.A. City Clerk	Huycke	

File: D04-20003 (SM)



August 19, 2020

Mary-Anne Dempster City Manager City of Richmond Hill

Dear Ms. Dempster:

Re: Request for Approval (Delegated Authority)

Enactment of a By-law to Remove Lands from Part Lot Control

BROOK RL HOMES LIMITED

Lots 1 and 2, and Blocks 259, 260 and 279, Plan 65M-4571

39, 41, 43, 45, 47, 49, 51, 53 Bawden Drive, 31, 33, 35, 37, 39, 41, 43, 45, 47, 49, 51, 53, 55

Ducharme Drive, and 116, 118, 120, 122 Hilts Drive

City of Richmond Hill City File: D04-20003

An application to Remove Lands from Part Lot Control was submitted to the City on May 21, 2020 by Fieldgate Homes on behalf of Brook RL Homes Limited (City File D04-20003) to facilitate the construction of 4 semi-detached dwelling units and 21 townhouse dwelling units (see enclosed plans). The application was deemed complete on June 9, 2020.

In this regard, a request has been submitted to pass a Part Lot Control Exemption By-law to exempt the said lands from Part Lot Control pursuant to Subsection 50(7) of the *Planning Act*. The applicant has submitted the requisite supporting documentation and no objections have been identified by either circulated departments or agencies to the request to remove the lands from Part Lot Control.

Pursuant to Council's Meeting held on June 24, 2020, the City Manager has been delegated the legislative power to enact a by-law to remove lands from part lot control pursuant to Subsection 50(7) of the *Planning Act* during the summer recess period.

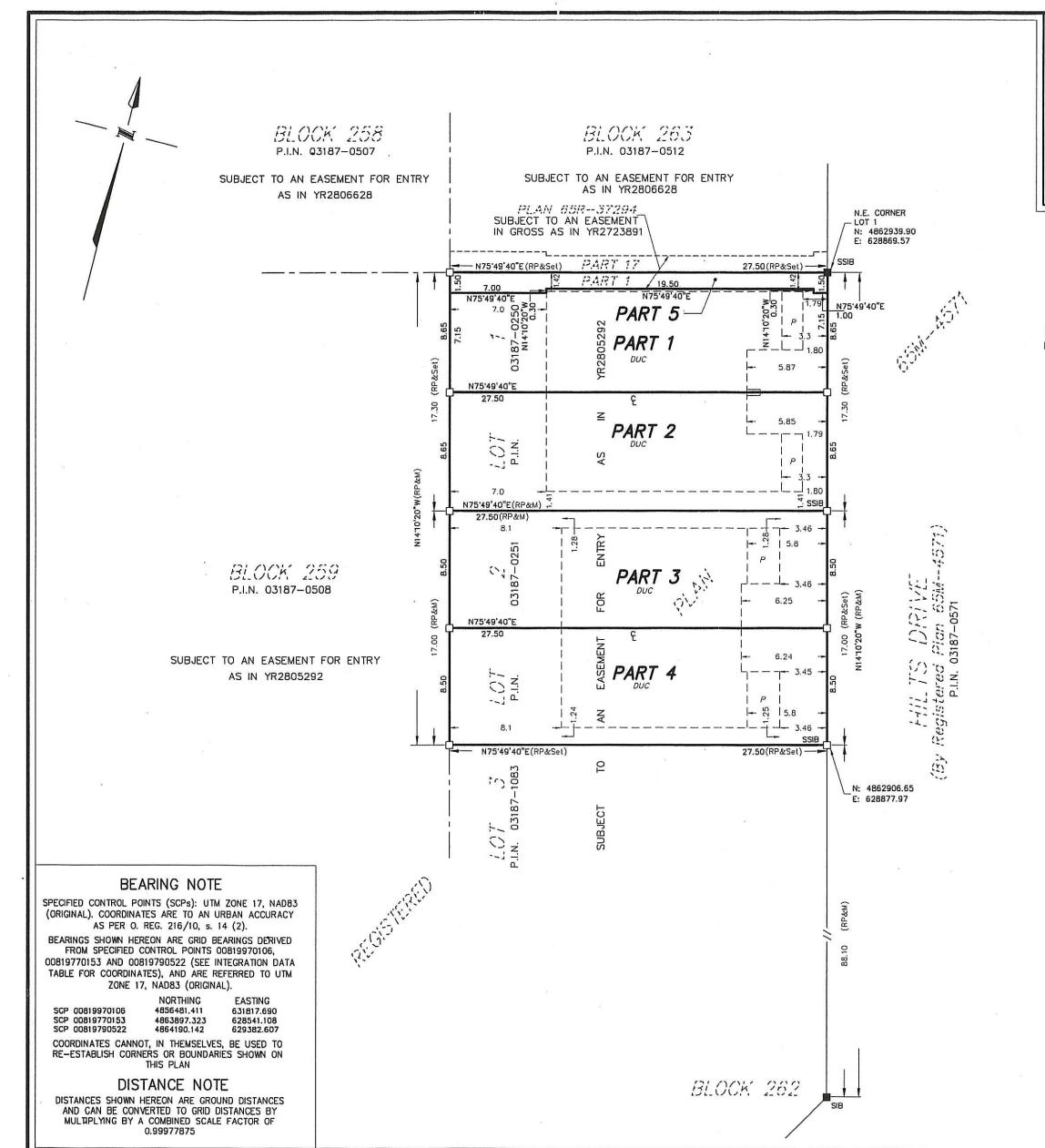
In accordance with the above, approval of By-law 108-20 is requested.

Sincerely

Kelvin Kwan, MCIP, RPP

Commissioner of Planning and Regulatory Services

Denis Beaulieu, Manager of Development – Subdivisions
 Sarah Mowder, Planner I – Subdivisions



REQUIRE THIS PLAN TO BE DEPOSITED UNDER THE LAND TITLES ACT

PLAN 65R-38882 RECEIVED AND DEPOSITED

CHRIS BERESNIEWCZ ONTARIO LAND SURVEYOR

REPRESENTATIVE FOR THE LAND REGISTRAF FOR THE LAND TITLES DIVISION OF YORK REGION. (No.65)

SCHEDULE

PART	ALL OF LOT	PLAN	ALL OF P.I.N.
1, 2 and 5	1	65M-4571	031870250
3 and 4	2		031870251

PART 5 IS SUBJECT TO AN EASEMENT IN GROSS AS IN YR2723891 PARTS 1 TO 5, INCLUSIVE, ARE SUBJECT TO AN EASEMENT FOR ENTRY AS IN YR2805292

> PLAN OF SURVEY OF LOTS 1 and 2

REGISTERED PLAN 65M-4571 CITY of RICHMOND HILL

REGIONAL MUNICIPALITY OF YORK

SCALE 1: 250

YOUNG & YOUNG SURVEYING (ETOBICOKE 2006) INC.

METRIC

DISTANCES AND CO-ORDINATES SHOWN ON THIS PLAN ARE IN METRES AND CAN BE CONVERTED TO FEET BY DIMDING BY 0.3048.

ALL FOUND SURVEY MONUMENTS ARE BY
DAVID B. SEARLES SURVEYING LTD., O.L.S. UNLESS NOTED
OTHERWISE ALL SET SURVEY MONUMENTS ARE IRON BARS UNLESS NOTED OTHERWISE

LEGEND

DENOTES SURVEY MONUMENT SET →

→

SURVEY MONUMENT FOUND - p-REGISTERED PLAN 65M-4571 N,S,E,W → → NORTH,SOUTH,EAST,WEST **-- --**MEASURED **-**STANDARD IRON BAR SHORT STANDARD IRON BAR P.I.N. → ⊢ PROPERTY IDENTIFIER NUMBER DUC → → DWELLING UNDER CONSTRUCTION

→ - PORCH → ← CENTRE LINE OF WALL

SURVEYOR'S CERTIFICATE

I CERTIFY THAT :

1. THIS SURVEY AND PLAN ARE CORRECT AND IN ACCORDANCE WITH THE SURVEYS ACT, THE SURVEYORS ACT, THE LAND TITLES ACT AND THE REGULATIONS MADE UNDER THEM. 2. THE SURVEY WAS COMPLETED ON THE 20th CAY OF MARCH, 2020.

MARCH 26, 2020.

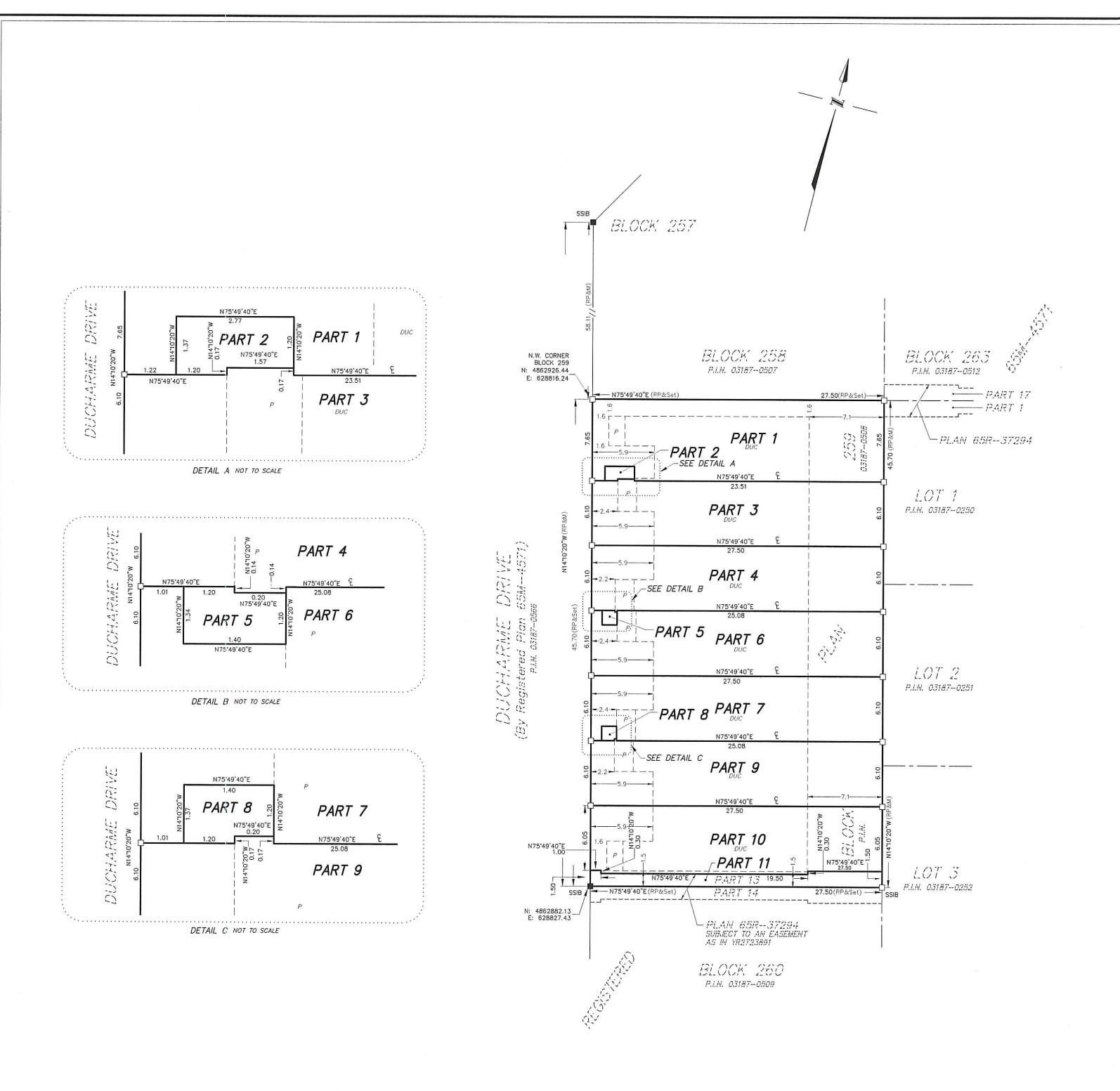
CHRIS BERESNIEWICZ





310 North Queen St., Unit 102, Toronto ON M9C-5K4 Tel: (416) 621-2676 - Fex: (416) 621-3360 E-MAIL : info@youngendyoung.ca

DRAWN: RJM CHECKED: R.T./C.B. PROJECT 17-T9720



PLAN 65R-REQUIRE THIS PLAN TO BE DEPOSITED UNDER THE LAND TITLES ACT RECEIVED AND DEPOSITED DATE : _ DATE : _ EPRESENTATIVE FOR THE LAND REGISTRAF CHRIS BERESNIEWICZ FOR THE LAND TITLES DIVISION OF ONTARIO LAND SURVEYOR YORK REGION. (No.65)

SCHEDULE

PART	ALL OF BLOCK	PLAN	ALL OF P.I.N.
TO 11 INCLUSIVE	259	65M-4571	03187-0508

PART 11 IS SUBJECT TO AN EASEMENT AS IN YR2723891

PLAN OF SURVEY OF BLOCK 259 REGISTERED PLAN 65M-4571 TOWN of RICHMOND HILL REGIONAL MUNICIPALITY OF YORK

SCALE 1: 250

YOUNG & YOUNG SURVEYING (ETOBICOKE 2006) INC.

METRIC

DISTANCES AND CO-ORDINATES SHOWN ON THIS PLAN ARE IN METRES AND CAN BE CONVERTED TO FEET BY DIVIDING BY 0.3048. BEARING NOTE

SPECIFIED CONTROL POINTS (SCPs): UTM ZONE 17, NAD83 (ORIGINAL). COORDINATES ARE TO AN URBAN ACCURACY AS PER O. REG. 216/10, s. 14 (2).

BEARINGS SHOWN HEREON ARE GRID BEARINGS DERIVED FROM SPECIFIED CONTROL POINTS 00819970106, 00819770153 AND 00819790522 (SEE INTEGRATION DATA TABLE FOR COORDINATES), AND ARE REFERRED TO UTM ZONE 17, NAD83 (ORIGINAL).

NORTHING SCP 00819970106 4856481.411 SCP 00819770153 SCP 00819790522 4863897.323 628541.108 4864190.142 629382.607 COORDINATES CANNOT, IN THEMSELVES, BE USED TO RE-ESTABLISH CORNERS OR BOUNDARIES SHOWN ON

DISTANCE NOTE

DISTANCES SHOWN HEREON ARE GROUND DISTANCES AND CAN BE CONVERTED TO GRID DISTANCES BY MULTIPLYING BY A COMBINED SCALE FACTOR OF 0.99977875

NOTE

ALL FOUND SURVEY MONUMENTS ARE BY
J. D. BARNES, O.L.S. UNLESS NOTED OTHERWISE
ALL SET SURVEY MONUMENTS ARE IRON BARS UNLESS NOTED OTHERWISE

LEGEND

DENOTES SURVEY MONUMENT SET → ⊢ SURVEY MONUMENT FOUND → FEGISTERED PLAN 65M-4571 N,S,E,W → ← NORTH,SOUTH,EAST,WEST M → ← MEASURED →

→

SHORT STANDARD IRON BAR → ⊢ PROPERTY IDENTIFIER NUMBER

→ ► DWELLING UNDER CONSTRUCTION DUC → ⊢ FACE OF WALL → ⊢ PORCH

SURVEYOR'S CERTIFICATE I CERTIFY THAT :

1. THIS SURVEY AND PLAN ARE CORRECT AND IN ACCORDANCE WITH THE SURVEYS ACT, THE SURVEYORS ACT, THE LAND TITLES ACT AND THE REGULATIONS MADE UNDER THEM. 2. THE SURVEY WAS COMPLETED ON THE DAY OF

→ ← CENTRE LINE OF WALL

DATE

CHRIS BERESNIEWICZ ONTARIO LAND SURVEYOR

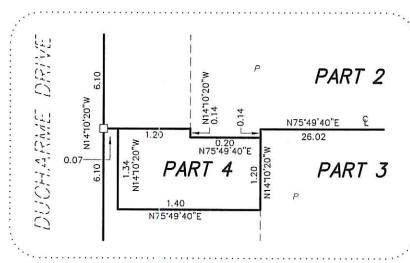
Young & Young Surveying

(ETOBICOKE 2006) INC.

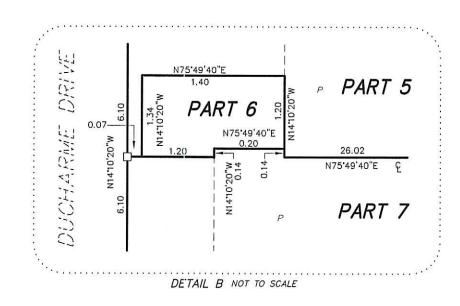
310 North Queen St., Suite 102, Toronto ON M9C 5K4 Tel: (416) 621-2676 - Fax: (416) 621-3360 E-MAIL: info@youngandyoung.ca

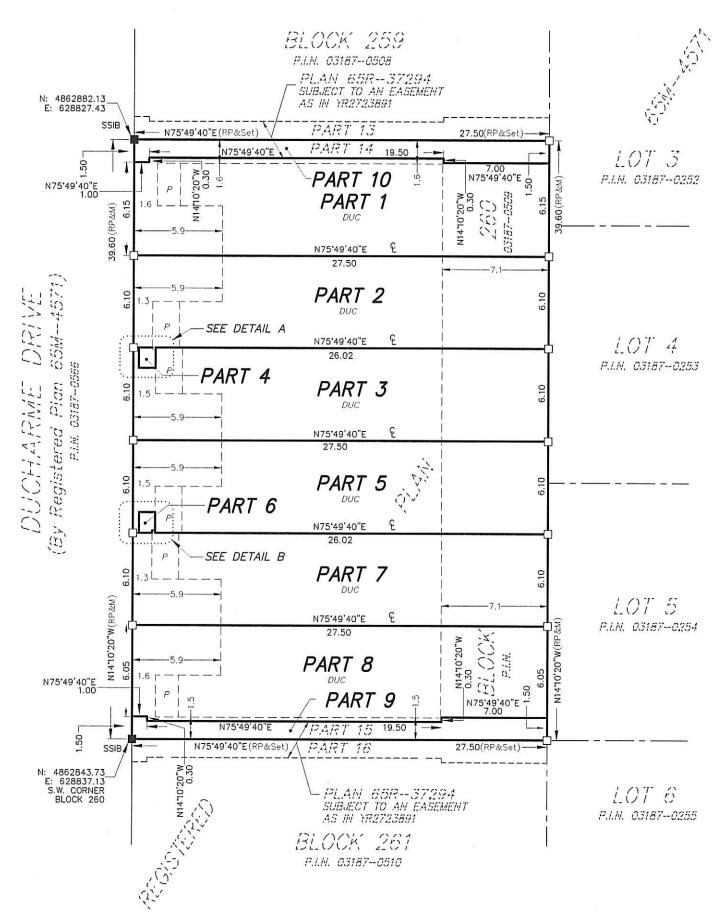
DRAWN BY CHECKED BY PROJECT 17-T9720





DETAIL A NOT TO SCALE





I REQUIRE THIS PLAN TO BE DEPOSITED UNDER THE LAND TITLES ACT	PLAN 65R-
SHOEN THE ENTRY THEES NOT	RECEIVED AND DEPOSITED
DATE :	DATE :
CHRIS BERESNIEWICZ ONTARIO LAND SURVEYOR	REPRESENTATIVE FOR THE LAND REGISTRAR FOR THE LAND TITLES DIVISION OF YORK REGION. (No.65)

SCHEDULE

PART	ALL OF BLOCK	PLAN	ALL OF P.I.N.
1 TO 10 INCLUSIVE	260	65M-4571	03187-0509

PARTS 9 and 10 ARE SUBJECT TO AN EASEMENT AS IN YR2723891

PLAN OF SURVEY OF BLOCK 260 REGISTERED PLAN 65M-4571 TOWN of RICHMOND HILL

REGIONAL MUNICIPALITY OF YORK

SCALE 1: 250

YOUNG & YOUNG SURVEYING

(ETOBICOKE 2006) INC.

METRIC

DISTANCES AND CO-ORDINATES SHOWN ON THIS PLAN ARE IN METRES AND CAN BE CONVERTED TO FEET BY DIVIDING BY 0.3048.

BEARING NOTE

SPECIFIED CONTROL POINTS (SCPs): UTM ZONE 17, NAD83 (ORIGINAL). COORDINATES ARE TO AN URBAN ACCURACY AS PER O. REG. 216/10, s. 14 (2).

BEARINGS SHOWN HEREON ARE GRID BEARINGS DERIVED FROM SPECIFIED CONTROL POINTS 00819970106, 00819770153 AND 00819790522 (SEE INTEGRATION DATA TABLE FOR COORDINATES), AND ARE REFERRED TO UTM ZONE 17, NAD83 (ORIGINAL).

NORTHING SCP 00819970106 4856481.411 631817.690 SCP 00819770153 SCP 00819790522 4863897.323 4864190.142 629382.607

COORDINATES CANNOT, IN THEMSELVES, BE USED TO RE-ESTABLISH CORNERS OR BOUNDARIES SHOWN ON THIS PLAN

DISTANCE NOTE

DISTANCES SHOWN HEREON ARE GROUND DISTANCES AND CAN BE CONVERTED TO GRID DISTANCES BY MULTIPLYING BY A COMBINED SCALE FACTOR OF

NOTE

ALL FOUND SURVEY MONUMENTS ARE BY J. D. BARNES, O.L.S. UNLESS NOTED OTHERWISE ALL SET SURVEY MONUMENTS ARE IRON BARS UNLESS NOTED OTHERWISE

LEGEND

DENOTES SURVEY MONUMENT SET →

→

SURVEY MONUMENT FOUND → ← REGISTERED PLAN 65M-4571 N,S,E,W → ⊢ NORTH,SOUTH,EAST,WEST M → ⊢ MEASURED SHORT STANDARD IRON BAR → → PROPERTY IDENTIFIER NUMBER DUC → ← DWELLING UNDER CONSTRUCTION

FW → ⊢ FACE OF WALL → ⊢ PORCH → ⊢ CENTRE LINE OF WALL

SURVEYOR'S CERTIFICATE

I CERTIFY THAT :

1. THIS SURVEY AND PLAN ARE CORRECT AND IN ACCORDANCE WITH THE SURVEYS ACT, THE SURVEYORS ACT, THE LAND TITLES ACT AND THE REGULATIONS MADE UNDER THEM. 2. THE SURVEY WAS COMPLETED ON THE 21st DAY OF

APRIL, 2020.

APRIL 28, 2020.

DATE

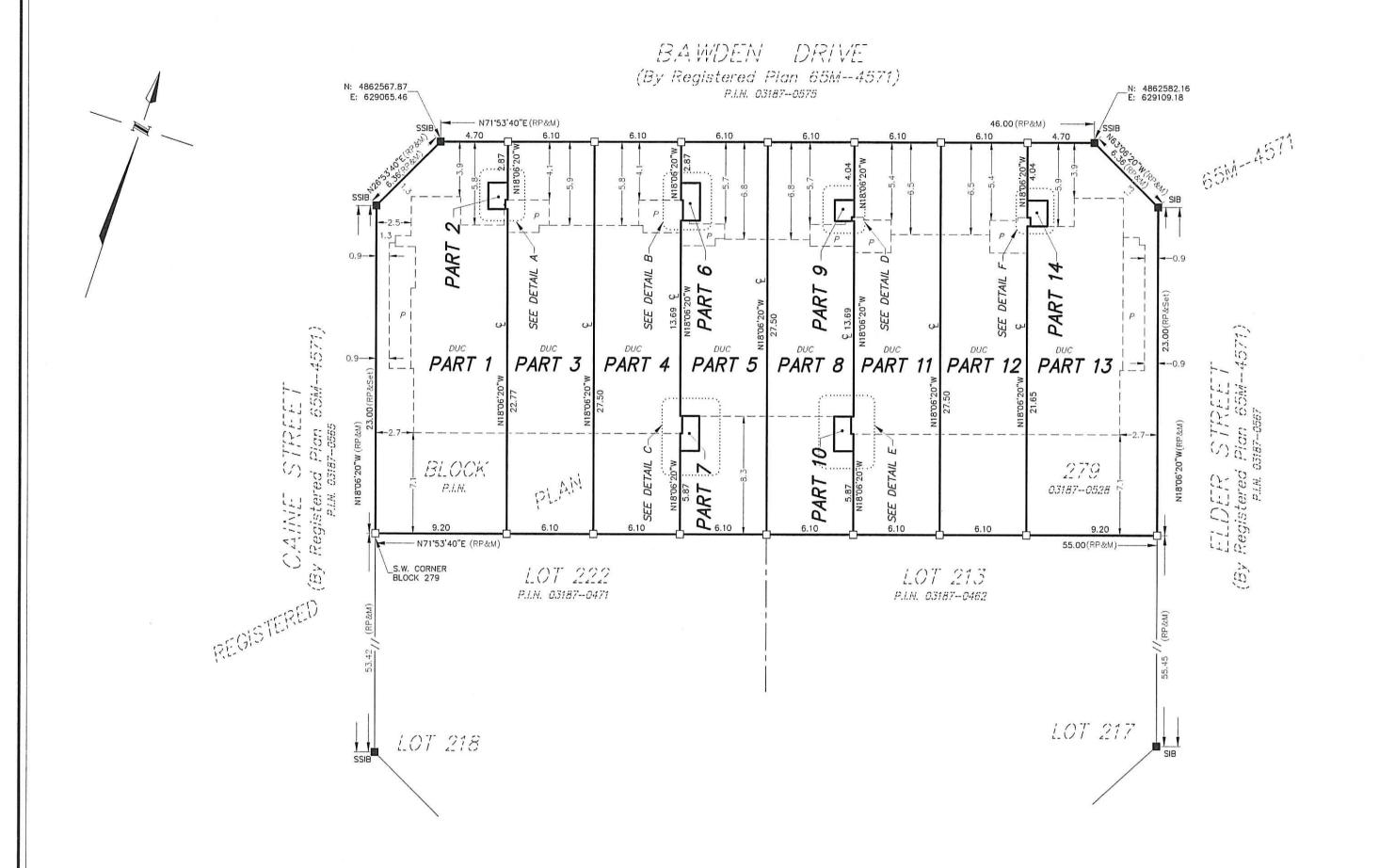
CHRIS BERESNIEWICZ ONTARIO LAND SURVEYOR

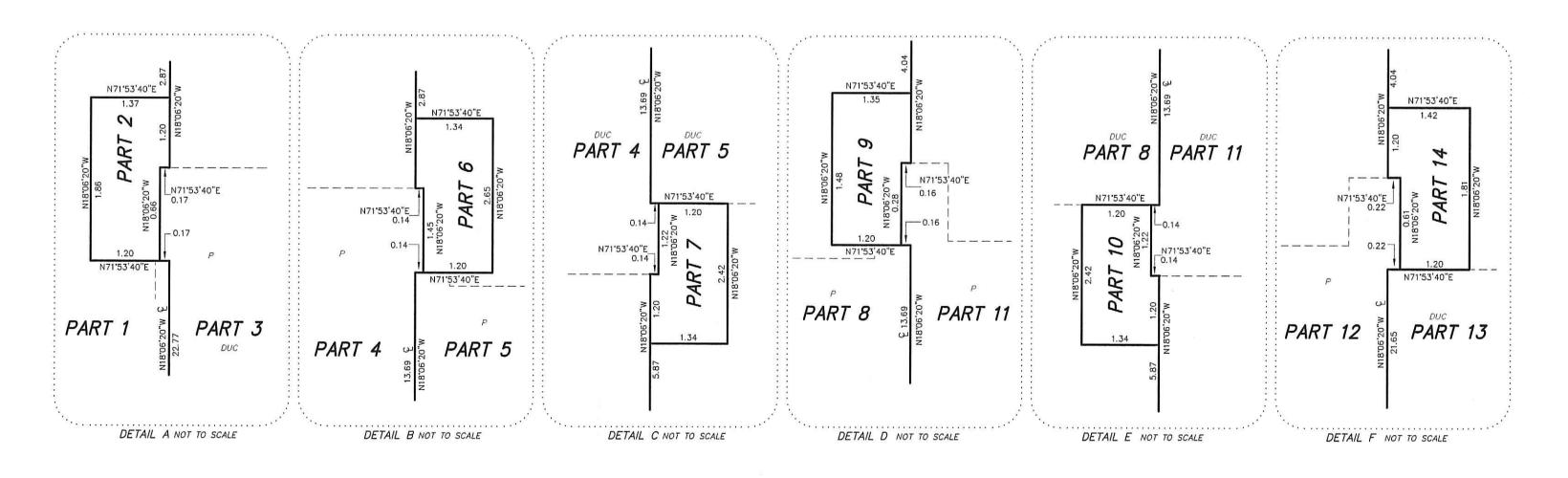
Young & Young Surveying

(ETOBICOKE 2006) INC.

310 North Queen St., Suite 102, Toronto ON M9C 5K4 Tel: (416) 621-2676 - Fax: (416) 621-3360 E-MAIL: info@youngandyoung.ca

DRAWN BY CHECKED BY RJM R.T./C.B. PROJECT 17-T9720





I REQUIRE THIS PLAN TO BE DEPOSITED UNDER THE LAND TITLES ACT	PLAN 65R-
SHOEN THE EARD THEES AST	RECEIVED AND DEPOSITED
DATE :	DATE:
CHRIS BERESNIEWICZ ONTARIO LAND SURVEYOR	REPRESENTATIVE FOR THE LAND REGISTRAR FOR THE LAND TITLES DIVISION OF YORK REGION. (No.65)

	SCHEDU	LE	
PART	ALL OF BLOCK	PLAN	ALL OF P.I.N.
1 TO 13 INCLUSIVE	279	65M-4571	03187-0528

PLAN OF SURVEY OF BLOCK 279 REGISTERED PLAN 65M-4571 TOWN of RICHMOND HILL REGIONAL MUNICIPALITY OF YORK

SCALE 1: 250

YOUNG & YOUNG SURVEYING

(ETOBICOKE 2006) INC. METRIC

DISTANCES AND CO-ORDINATES SHOWN ON THIS PLAN ARE IN METRES AND CAN BE CONVERTED TO FEET BY DIVIDING BY 0.3048. BEARING NOTE

SPECIFIED CONTROL POINTS (SCPs): UTM ZONE 17, NAD83 (ORIGINAL). COORDINATES ARE TO AN URBAN ACCURACY AS PER O. REG. 216/10, s. 14 (2).

BEARINGS SHOWN HEREON ARE GRID BEARINGS DERIVED FROM SPECIFIED CONTROL POINTS 00819970106, 00819770153 AND 00819790522 (SEE INTEGRATION DATA TABLE FOR COORDINATES), AND ARE REFERRED TO UTM ZONE 17, NAD83 (ORIGINAL).

NORTHING 4856481.411 631817.690 4863897.323 628541.108 SCP 00819970106 SCP 00819770153

COORDINATES CANNOT, IN THEMSELVES, BE USED TO RE-ESTABLISH CORNERS OR BOUNDARIES SHOWN ON THIS PLAN

DISTANCE NOTE

DISTANCES SHOWN HEREON ARE GROUND DISTANCES AND CAN BE CONVERTED TO GRID DISTANCES BY MULTIPLYING BY A COMBINED SCALE FACTOR OF 0.99977875

NOTE

ALL FOUND SURVEY MONUMENTS ARE BY J. D. BARNES, O.L.S. UNLESS NOTED OTHERWISE ALL SET SURVEY MONUMENTS ARE IRON BARS UNLESS NOTED OTHERWISE

LEGEND

DENOTES SURVEY MONUMENT SET →

→

SURVEY MONUMENT FOUND → FEGISTERED PLAN 65M-4571 N,S,E,W → → NORTH,SOUTH,EAST,WEST M → ⊢ MEASURED → ► STANDARD IRON BAR → ⊢ SHORT STANDARD IRON BAR SSIB P.I.N. → PROPERTY IDENTIFIER NUMBER DUC → ⊢ FACE OF WALL

SURVEYOR'S CERTIFICATE

→ PORCH

I CERTIFY THAT :

1. THIS SURVEY AND PLAN ARE CORRECT AND IN ACCORDANCE WITH THE SURVEYS ACT, THE SURVEYORS ACT, THE LAND TITLES ACT AND THE REGULATIONS MADE UNDER THEM.

2. THE SURVEY WAS COMPLETED ON THE DAY OF

DATE

CHRIS BERESNIEWICZ ONTARIO LAND SURVEYOR

Young & Young Surveying

(ETOBICOKE 2006) INC.

310 North Queen St., Suite 102, Toronto ON M9C 5K4 Tel: (416) 621-2676 - Fax: (416) 621-3360 E—MAIL: info@youngandyoung.ca

DRAWN BY CHECKED BY R.T./C.B. PROJECT 17-T9720

